

### Seattle Department of Transportation **"MISSING LINK" BIKE ROUTE STUDY SURVEY REPORT**

#### **OVERVIEW**

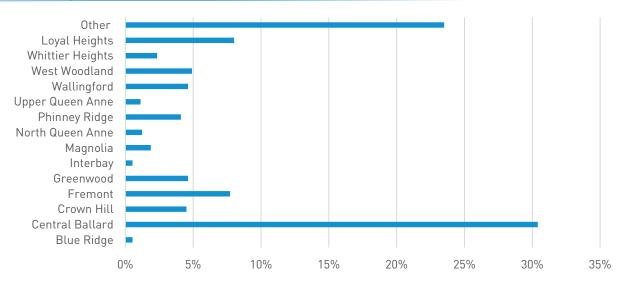
#### 1,739 Total Responses

The Seattle Department of Transportation (SDOT) launched an online survey to seek community feedback on what an alternative "Missing Link" connection using 17th Ave NW, Leary Ave NW, and NW Market St would look like and mean for community members and businesses. The "Missing Link" Bike Route Study online survey opened on July 24, 2023, and closed September 8, 2023. The survey was shared via the project listserv, aframes in the project area, a neighborhood mailer, door-to-door outreach to nearby businesses, tabling, and was posted to the project webpage. We will continue to connect with the community regarding proposed project designs and gather feedback on how to best design this route.

#### **PROJECT BACKGROUND**

Councilmember Dan Strauss and Mayor Bruce Harrell requested that SDOT study this route as an option for connecting the Burke-Gilman Missing Link with an all ages and abilities bicycle facility through Ballard along NW Market St, Leary Ave NW, and 17th Ave NW. The Burke-Gilman Trail Missing Link is the longplanned multi-use trail safety improvements along 1.4 miles of Salmon Bay east of the Ballard Locks connecting the two existing sections of the Burke-Gilman Trail in Ballard. SDOT has a 100% design for a proposed route along Shilshole Ave NW, however construction along this route has been paused due to ongoing litigation for over 25 years. This route remains an option if these legal challenges are resolved. Moving forward with designs for the Market/Leary/17th route will help us understand how this project will improve connectivity in the bike network, as well as potential impacts.

## 1 In which neighborhood is your residence or business?

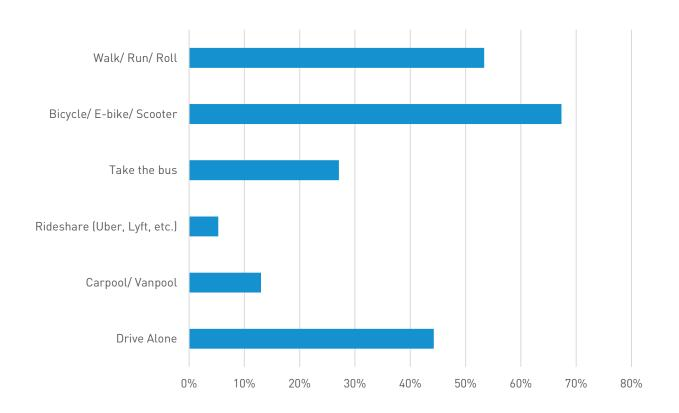


ANSWER CHOICES	RES	PONSES
Blue Ridge	9	1%
Central Ballard	520	30%
Crown Hill	77	5%
Fremont	132	8%
Greenwood	79	5%
Interbay	9	1%
Magnolia	32	2%
North Queen Anne	21	1%
Phinney Ridge	70	4%
Upper Queen Anne	19	1%
Wallingford	79	5%
West Woodland	84	5%
Whittier Heights	40	2%
Loyal Heights	137	8%
Other (please specify)	402	24%
Total Respondents: 1,710		





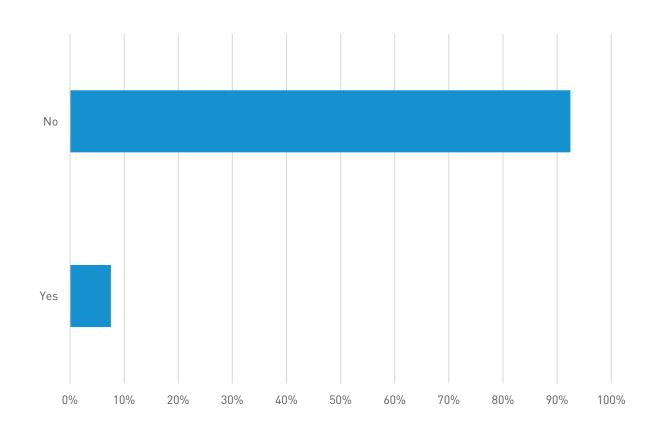
How do you typically travel and visit businesses along NW Market St/Leary Ave NW/17th Ave NW? Please select all that apply.



ANSWER CHOICES	RESP	RESPONSES	
Drive alone	756	44%	
Carpool / Vanpool	222	13%	
Rideshare (Uber, Lyft, etc.)	90	5%	
Take the bus	463	27%	
Bicycle / E-bike / Scooter	1151	67%	
Walk / Run / Roll	912	53%	
Total Respondents: 1,709			



Do you own or manage an organization or business that requires travel in this area of central Ballard? Please refer to the map below.

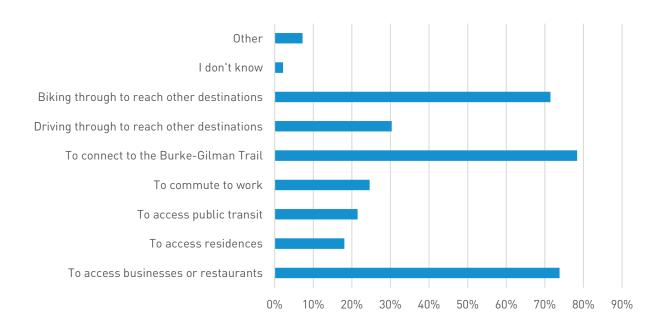


ANSWER CHOICES	RESPO	RESPONSES	
Yes	129	8%	
No	1577	92%	
Total Respondents: 1,706			

\*Respondents who answered "Yes" to this question received questions 15 through 24 regarding their businesses.



#### How would you use the 17th/Leary/Market route? Please select all that apply.



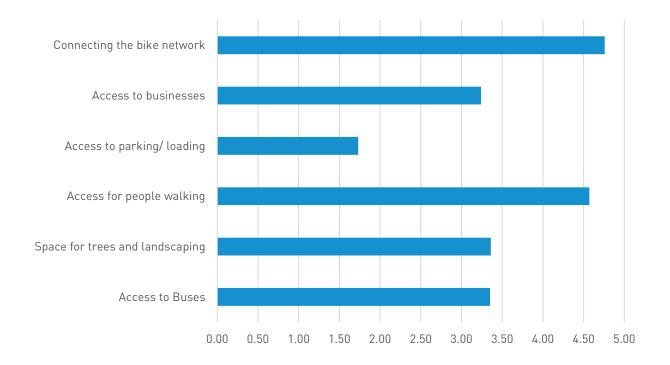
ANSWER CHOICES	RESP	ONSES
To access businesses or restaurants	1119	74%
To access residences	274	18%
To access public transit	326	22%
To commute to work	373	25%
To connect to the Burke-Gilman Trail	1188	78%
Driving through to reach other destinations	460	30%
Biking through to reach other destinations	1083	71%
l don't know	33	2%
Other (please specify)	110	7%
Total Respondents: 1,516		

The top five responses for other, included:

- 1. For leisure or exercise, 34%
- 2. To access local amenities, 19%
- 3. This route isn't safe enough to use, 19%
- 4. Wouldn't use this route, 19%
- 5. Prefers another route, 15%



#### Please rank the following priorities in this corridor:

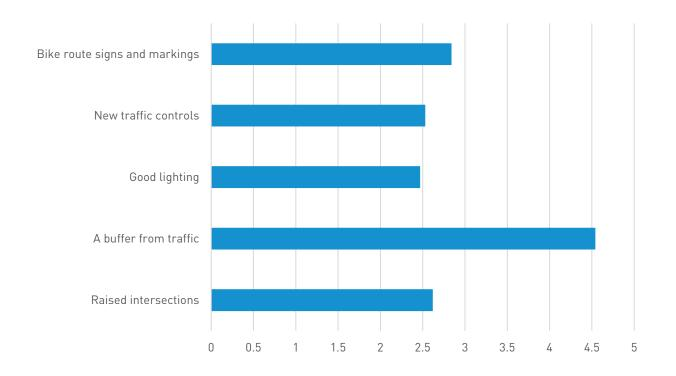


ANSWER CHOICES	SCORE
Access to buses	3.35
Space for trees and landscaping	3.36
Access for people walking	4.57
Access for parking / loading	1.73
Access to businesses	3.24
Connecting the bike network	4.76
Total Respondents: 1,512	





What design elements would you need to feel comfortable with this Missing Link Connection? Please rank the following priorities in this corridor:

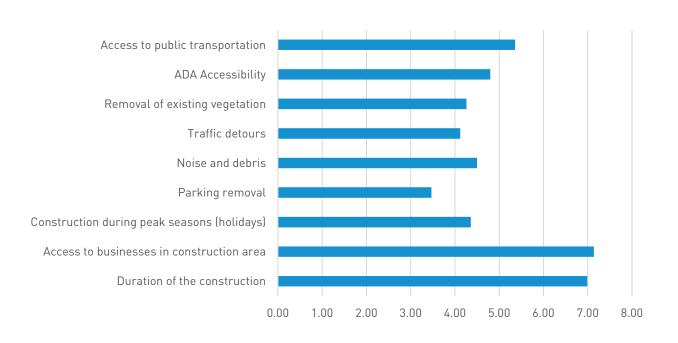


ANSWER CHOICES	SCORE
Raised intersections	2.62
A buffer from traffic	4.54
Good lighting	2.47
New traffic controls	2.53
Bike route signs and markings	2.84
Total Respondents: 1,458	





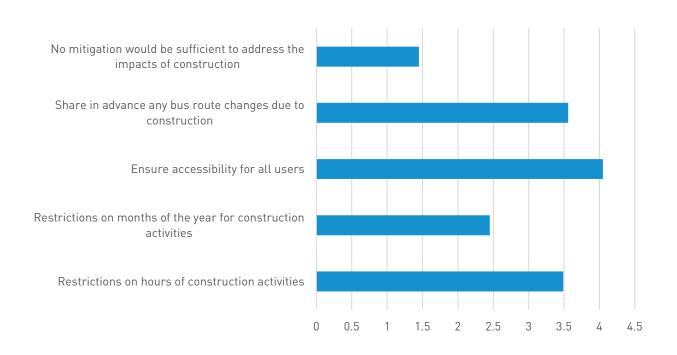
Please rank the following common construction impacts in order from most concerning impact to least concerning impact:



ANSWER CHOICES	SCORE
Duration of the construction	6.99
Access to businesses in construction area	7.14
Construction during peak seasons (holidays)	4.36
Parking removal	3.47
Noise and debris	4.5
Traffic detours	4.12
Removal of existing vegetation	4.26
ADA accessibility	4.8
Access to public transportation	5.36
Total Respondents: 1,444	



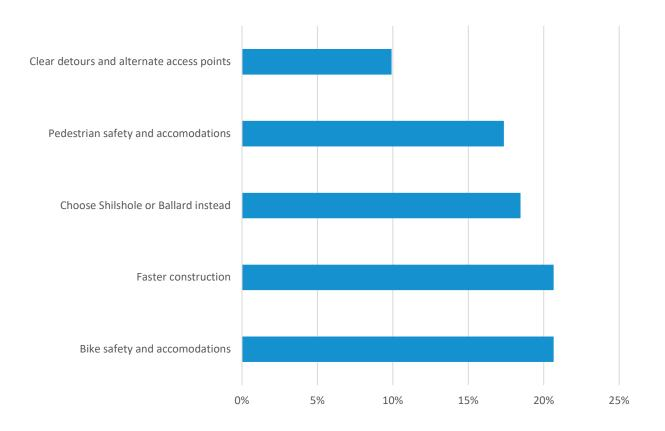
### What mitigations would you like to see to reduce the construction impacts in the project area? Please rank the following:



ANSWER CHOICES	SCORE
Restrictions on hours of construction activities	3.49
Restrictions on months of the year for construction	2.45
Ensure accessibility for all users	4.05
Share in advance any bus route changes	3.56
No mitigation would be sufficient	1.45
Total Respondents: 1,346	



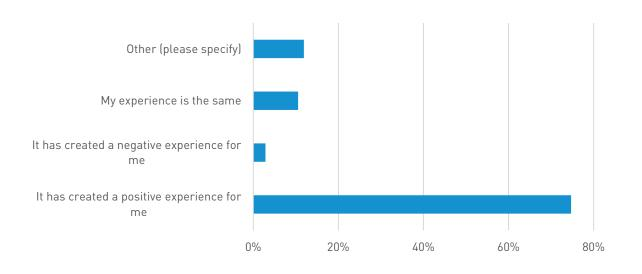
### Are there other mitigations you would like to see to reduce the construction impacts in the project area?



TOP 5 WRITE-IN ANSWERS	RESPONSES	
Safety and amenities for people biking	75	21%
Shorter construction timeline	75	21%
Choose route on Shilshole or Ballard instead	67	18%
Safety and amenities for people walking	63	17%
Clear detours and alternate access points during construction	36	10%
Total Respondents: 363		



How has the new, wider sidewalk on NW Market St between the Ballard Locks and 24th Ave NW changed your travel experience when walking and biking?



ANSWER CHOICES	RESP	RESPONSES	
It has created a positive experience for me	1119	75%	
It has created a negative experience for me	43	3%	
My experience is the same	158	11%	
Other (please specify)	178	12%	
Total Respondents: 1,498			

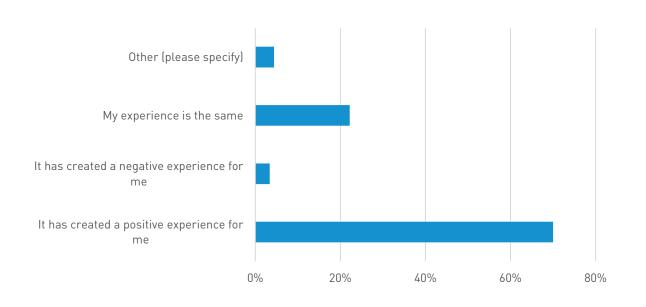
The top five responses for other, included:

- 1. Too much mixing of people walking and people biking, 49%
- 2. Need for more signage and/or markings for people walking and biking, 30%
- 3. Too many trees removed along corridor, 13%
- 4. Unsafe, 13%
- 5. Creates conflicts between people walking/biking and people driving, especially with driveways, 5%



"Missing Link" Bike Route Study Survey Summary

How has the new NW Market St between Ballard Locks and 24th Ave NW pedestrian improvements changed your experience visiting businesses?




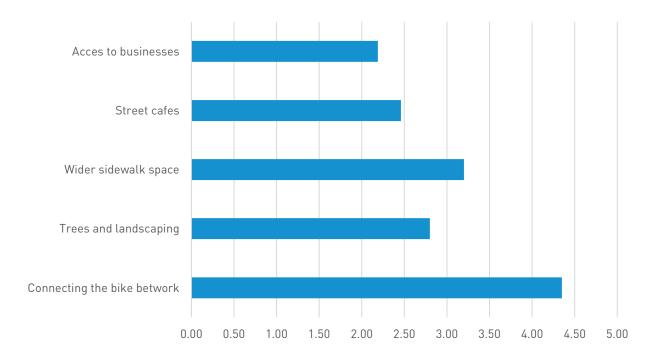
ANSWER CHOICES	RESP	RESPONSES	
It has created a positive experience for me	1034	70%	
It has created a negative experience for me	50	3%	
My experience is the same	328	22%	
Other (please specify)	65	4%	
Total Respondents: 1,477			

The top five responses for other, included:

- 1. Concerned about long-term impacts from construction, 40%
- 2. Improvements are disruptive to traffic and/or parking, 25%
- 3. Overall approval of the improvements, 18%
- 4. Concerned about shared use path for people walking and biking, 14%
- 5. Not applicable or no change, 3%



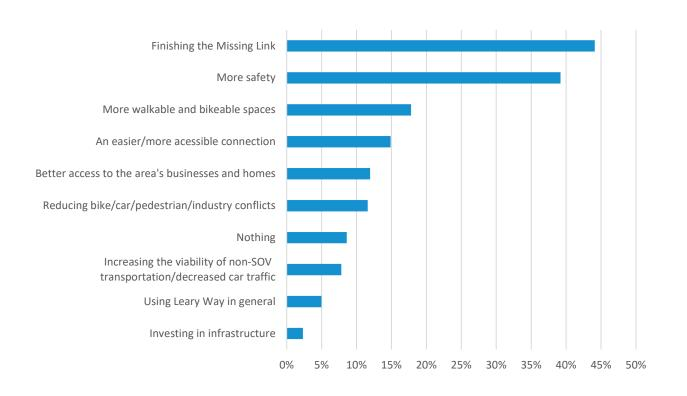




ANSWER CHOICES	SCORE
Connecting the bike network	4.35
Trees and landscaping	2.8
Wider sidewalk space	3.2
Street cafes	2.46
Access to businesses	2.19
Total Respondents: 1,322	



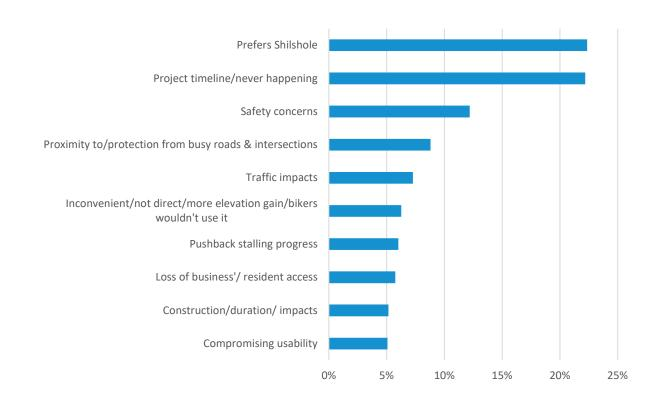
### What is one positive thing you are excited about regarding this proposed project?



TOP 10 WRITE-IN ANSWERS	RES	PONSES
Finishing the Missing Link	513	44%
Enhancing safety in the area	456	39%
More space for people walking and biking	207	18%
An easier/more accessible connection for people biking	173	15%
Better access to businesses and homes in the area	139	12%
Reducing conflicts between people walking/biking and people driving	135	12%
Nothing	100	9%
Increasing the possibility of multimodal transportation systems	91	8%
Using Leary Way, in general	58	5%
Investing in infrastructure improvements	27	2%
Total Respondents: 1,163		



### What is one thing you are concerned about regarding this proposed project?



TOP 10 WRITE-IN ANSWERS	RESPONSES	
Prefers Shilshole route	264	22%
Project timeline and project never reaching completion	262	22%
Concerns around safety for people walking and biking	144	12%
Proximity to and protection from busy roads and intersections	104	9%
Impacts to traffic for people driving	86	7%
Not a convenient route, so people biking wouldn't use it	74	6%
Pushback could and will stall progress	71	6%
Potential access restrictions for businesses/residences	68	6%
Construction duration and impacts	61	5%
Compromising usability of Leary for all users	60	5%
Total Respondents: 1,181		



/.

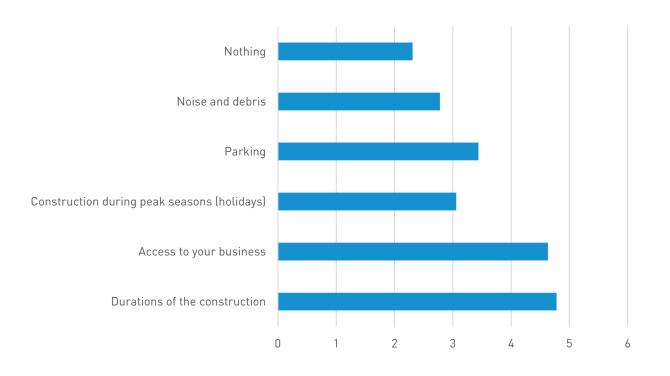
Due to the number of varied concerns brought up, the table on the prior page shows the top 10 common categories of responses, and other categories that were less common are summarized below. While these categories of responses were less common, we acknowledge that doesn't make them any less important, so we're including them below to emphasize the value of community members' unique perspectives. Some responses corresponded to multiple categories, so total percentages may be greater than 100 percent.

Other responses, included:

- Not enough separation between people walking and people biking, causing risks for people biking encountering people walking blocking their path and people walking finding themselves near higher-speed bicycles, 5%
- Overprioritizing businesses, freight, and/or vocal stakeholders, resulting in a design that does not meet the needs of other community members, 5%
- Need for greater bicyclist accommodations to further increase safety, accessibility, and/or usability, 4%
- Cost of the project, and a desire for funds to come from elsewhere, 3%
- Overprioritizing cars in the design, including parking availability, 3%
- Concerns related to the Market St. segment including busy intersections, amount of vehicle traffic, and Farmers' Market complications, 3%
- Tree removal, resulting in a number of impacts including lower carbon capture, decreased corridor beauty, and reduced protection from heat created by sunlight reflecting off concrete, 3%
- A design outcome that is ultimately car-centric in nature, defeating the purpose of investing in bicycle infrastructure, 2%
- Prefers a route along Ballard Ave instead, 2%
- A lack of routes for people walking and biking until the project is complete, 2%
- Causing new lawsuits that further delay the process, 2%
- People ignoring traffic signals and speed limits, making traffic calming features less effective and introducing safety risks not factored into the design, 2%
- A need for clear signage on this new route to ensure it is easy to follow, 2%
- Reducing bus access and reliability, 2%



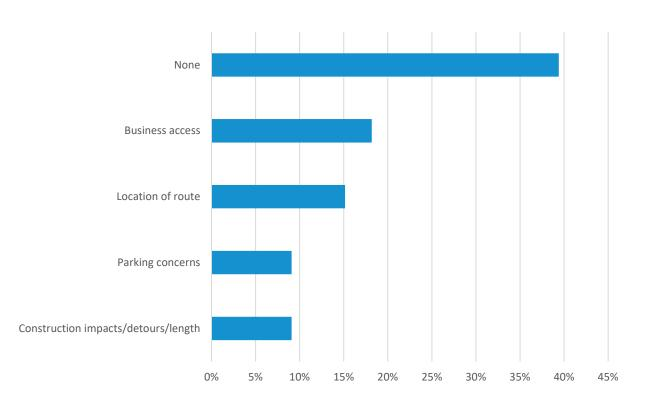
If this project were to be constructed, what would be your main concerns construction would have on your business. Please rank the following:



ANSWER CHOICES	RESPONSES
Durations of the construction	4.78
Access to your business	4.63
Constructions during peak seasons (holidays)	3.06
Parking	3.44
Noise and debris	2.78
Nothing	2.31
Total Respondents: 87	



#### Do you have any other concerns for your business about construction?

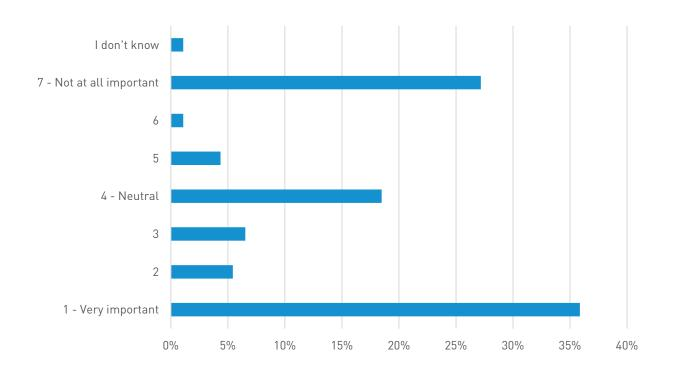


TOP 5 WRITE-IN ANSWERS	RESPONSES	
None	13	39%
Business access	6	18%
Location of bike route	5	15%
Concerns related to customer and employee parking	3	9%
Construction impacts including detours and construction duration	3	9%
Total Respondents: 33		





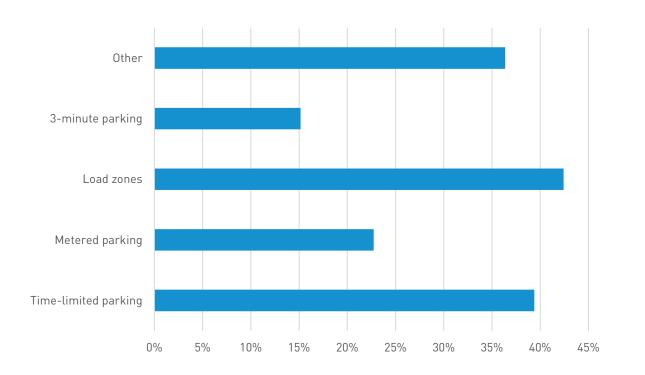
### How important is on-street parking for your employees?



ANSWER CHOICES	RESPO	RESPONSES	
1 – Very important	33	36%	
2	5	5%	
3	6	7%	
4 – Neutral	17	18%	
5	4	4%	
6	1	1%	
7 – Not at all important	25	27%	
l don't know	1	1%	
Total Respondents: 92			



If there are impacts to parking, what would you/your business need to manage on-street parking or loading needs? Please select all that apply.



ANSWER CHOICES	RE	RESPONSES	
Time-limited parking	26	39%	
Metered parking	15	23%	
Load zones	28	42%	
3-minute parking	10	15%	
Other (please specify)	24	36%	
Total Respondents: 66			

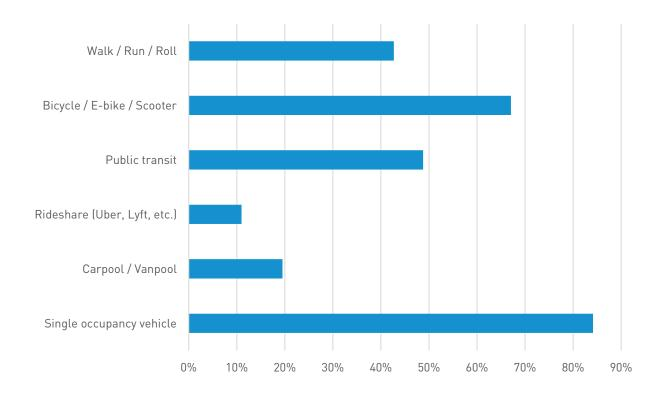
The top five responses for other, included:

- 1. Preserving access to parking, 12%
- 2. None, 11%
- 3. Further restricting/metering parking spots and increasing enforcement, 6%
- 4. Retaining load zones, 3%
- 5. Unrestricting parking along the corridor, 3%





How do your employees travel to your business or organization? Please select all that apply.

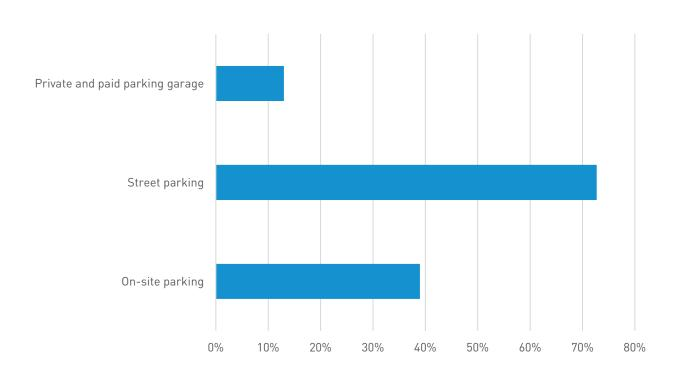


ANSWER CHOICES	RESPO	RESPONSES	
Single occupancy vehicle	69	84%	
Carpool / Vanpool	16	20%	
Rideshare (Uber, Lyft, etc.)	9	11%	
Public transit	40	49%	
Bicycle / E-bike / Scooter	55	67%	
Walk / Run / Roll	35	43%	
Total Respondents: 82			



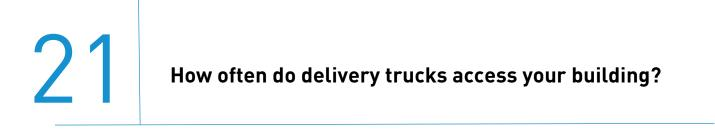
"Missing Link" Bike Route Study Survey Summary

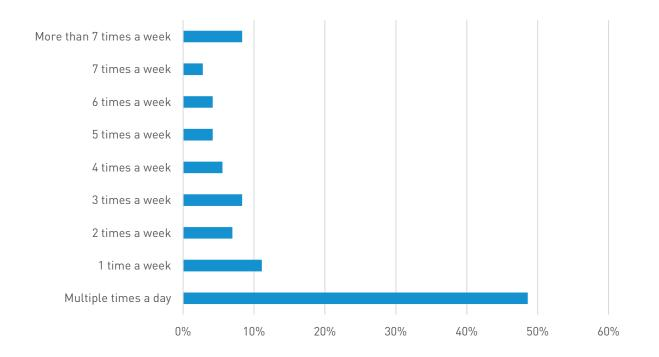
If using a single occupancy vehicle or carpool/vanpool, where do employees park when visiting your business/organization? Please select all that apply.



ANSWER CHOICES	RESPO	RESPONSES	
On-site parking	30	39%	
Street parking	56	73%	
Private and paid parking garage	10	13%	
Total Respondents: 77			





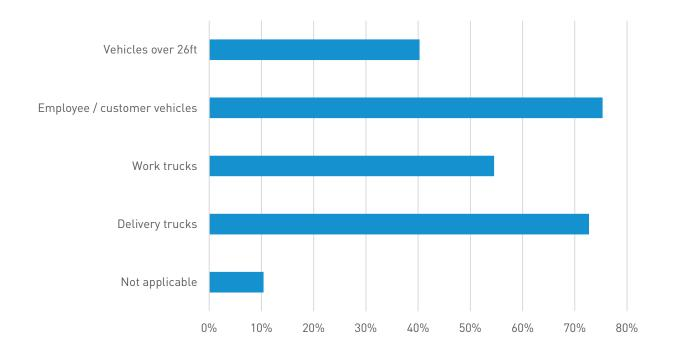


ANSWER CHOICES	RESP	RESPONSES	
Multiple times a day	35	49%	
1 time a week	8	11%	
2 times a week	5	7%	
3 times a week	6	8%	
4 times a week	4	6%	
5 times a week	3	4%	
6 times a week	3	4%	
7 times a week	2	3%	
More than 7 times a week	6	8%	
Total Respondents: 72			





### What kinds of vehicles access your business/organization? Please select all that apply.

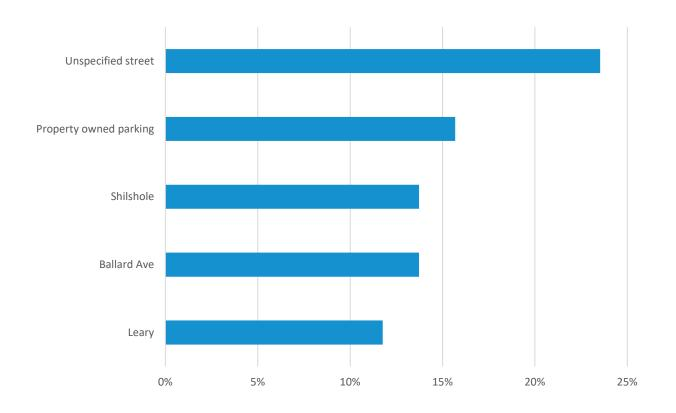


ANSWER CHOICES	RESP	RESPONSES	
Not applicable	8	10%	
Delivery trucks	56	73%	
Work trucks	42	55%	
Employee / Customer vehicles	58	75%	
Vehicles over 26ft	31	40%	
Total Respondents: 77			





#### Where do delivery vehicles access your business/organization?

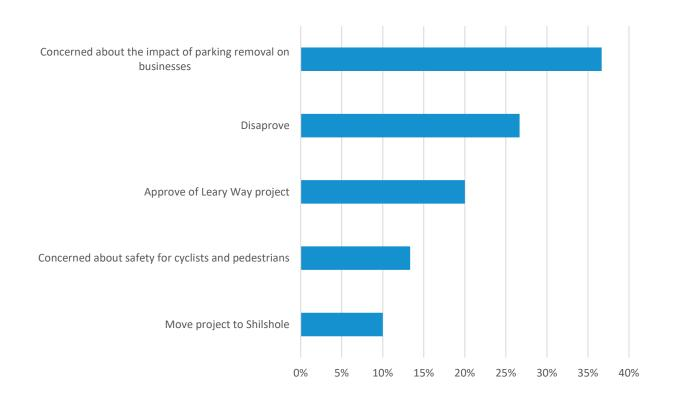


TOP 5 WRITE-IN ANSWERS	RES	RESPONSES	
Unspecified street parking	12	24%	
Property-owned parking	8	16%	
Shilshole Ave NW	7	14%	
Ballard Ave NW	7	14%	
Leary Ave NW	6	12%	
Total Respondents: 51			





### Anything else you want to share about your operations, or other feedback on the project?



TOP 5 WRITE-IN ANSWERS	RES	RESPONSES	
Concerns about the impact of parking removal	11	37%	
Disapproval of the project	8	27%	
Approval of the project	6	20%	
Concerns about safety for people walking and biking	4	13%	
Prefers Shilshole route	3	10%	
Total Respondents: 30			

